FDAC UPDATE

LAFCO

Issued an RFP

The Commission will consider soliciting professional services to produce a special study in the potential reorganization of fire protection services countywide. – LAFCO

- What is the financial impact for fire districts when annexing areas within their spheres?
- What is the financial impact for CSA 48 when detaching areas following those annexations within the fire districts' spheres?

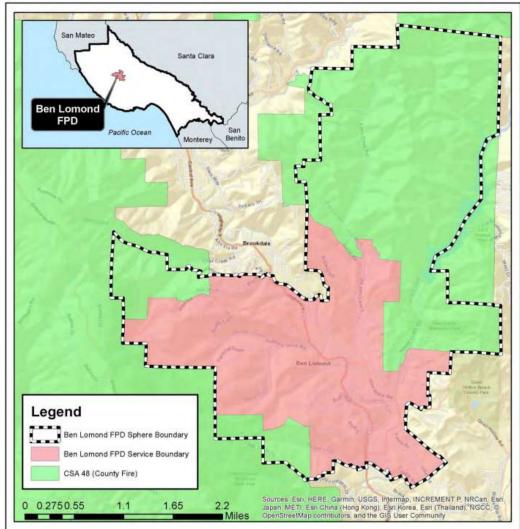
Service Delivery to Align with Sphere of Influence.

5-Areas of CSA 48 recommended to Move to Alternate Fire District

- Ben Lomond Fire Protection District 496 Parcels
- Boulder Creek Fire Protection District 486 Parcels
- Central Fire Protection District 672 Parcels
- Felton Fire Protection District 12 Parcels
- Pajaro Valley fire Protection District 2,514 Parcels
- 1 -Area recommend to be moved under CSA-48 or another Fire Protection District
- CSA Pajaro Valley Dunes

Ben Lomond Fire Protection District 496 Parcels

Figure 19: BLFPD's Potential Annexation Areas

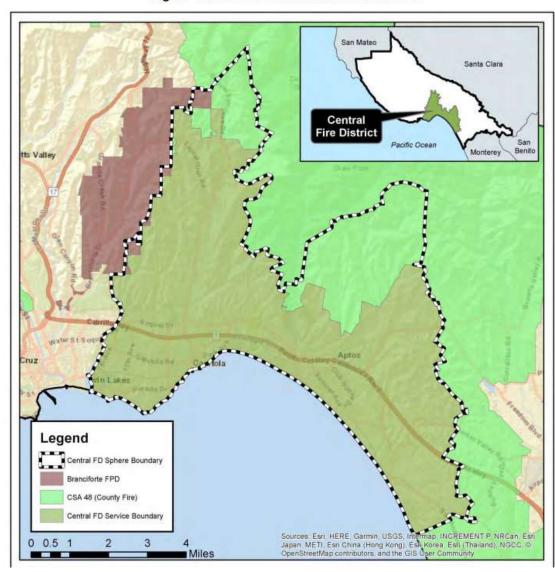


Boulder Creek Fire Protection District 486 Parcels

Figure 28: BCFPD's Potential Annexation Areas Santa Clara Legend County Boulder Creek FPD Sphere Boundary Boulder Creek FPD Service Boundary CSA 48 (County Fire) Santa Clara **Boulder Creek** Pacific Ocean Sources: Esri, HERE, Garmin, USGS, Intermap, INCREMENT P. NRCan, Esri, Japan, METI, Esri China (Hong Kong), Esik Koreak Esri (Thailand), NGCC, @ 0.5 1 OpenStreetMap contributors, and the GIS User Community

Central Fire Protection District 672 Parcels

Figure 45: CFD's Potential Annexation Areas



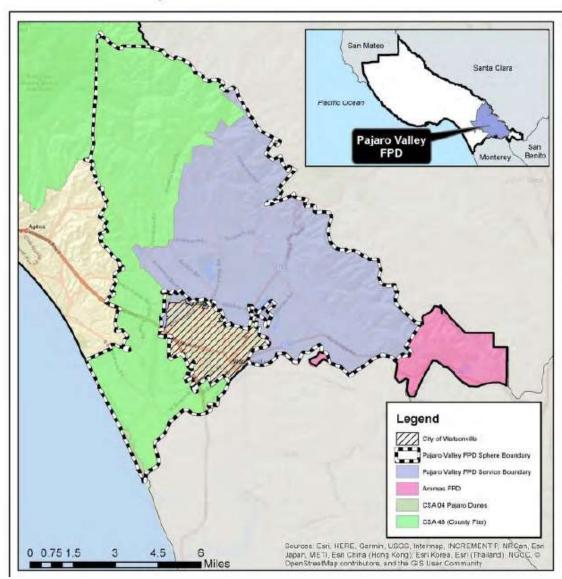
Felton Fire Protection District 12 Parcels

Figure 70: FFPD's Potential Annexation Areas



Pajaro Valley
Protection District
2,514 Parcels

Figure 79: PVFPD's Potential Annexation Areas



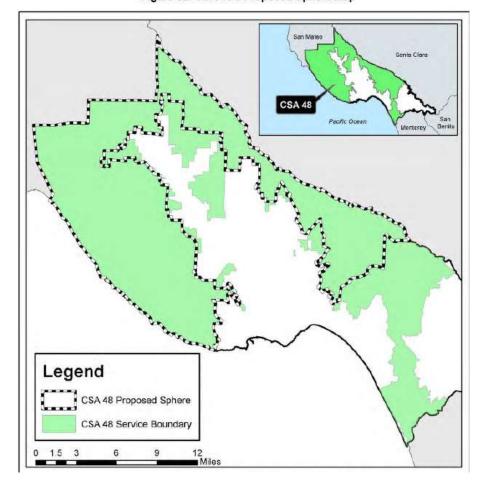


FDAC UPDATE LAFCO CSA 48 Boundry

Figure 55: CSA 48's Vicinity Map

Legend CSA 48 Sphere Boundary CSA 48 Service Boundary Sources: Esn. HERE, Gamm, USGS, Intermap, INCREMENT P. NRCan, Esn. Japan, METI. Esn. China (Heing Kong), Esn. Korea, Esn. (Thailand), NGCC, G. OpenSweetMap contributors, and the GIS User Community.

Figure 62: CSA 48's Proposed Sphere Map



FDAC UPDATE

	SOI District	LAFCO	Parcels
	Ben Lomond		496
	Boulder Creek		486
	Central Fire		672
	Felton		12
	Pajaro Valley (Cor	ralitos)	2,514
VEA CHUZ 1	CSA 4		628



Total 4,808

FDAC UPDATE Retention and Recruitment

Recruitment and Retention Sub-Committee Update

- County Web-site -
- Onboarding new Recruits Process
 - Volunteer Onboarding
 - Support Positions
 - Volunteer Handbook
- Commercial Drivers Water Tender Support



FDAC UPDATE County Fire Master Plan

County Fire Master Plan – Strategy

- Outreach Solicit input from Community
 - What they want to see out of their Fire Service
 - Community Meetings (Each District, Each Fire Station)
- Objectives Tied into County Strategic Plan (Board Approved)

